













ROBERTSONPET

#### Note:

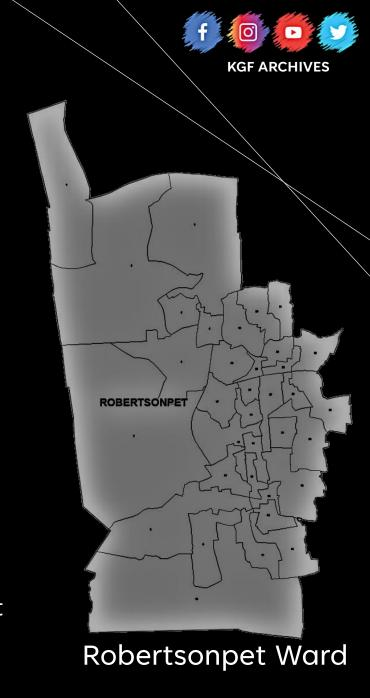
- Ward No. 1 and 2 owned by BEML
- Ward No. 3 to 18 owned by BGML
- Ward No. 19 to 35 Town area

- 1. BEML Officer's Quarters
- 2. BEML Employee's Quarters
- 3. Balaghat
- 4. Tank Block
- 5. Oriental
- 6. Henry's
- 7. Bullen's
- 8. Edgar's
- 9. Challappa
- 10. Chinnakannu
- 11. Rivetter's Block
- 12. St. Mary's

- 13. BGML Hospital
- 14. Albert
- 15. S.T Block
- 16. E.T Block
- 17. N.T Block
- 18. Kenneddy's
- 19. Swaminathapuram
- 20. Sriram Nagar
- 21. Someshwara Block
- 22. Swarna Nagar
- 23. Masjid
- 24. Geetha Road

- 25. Jain
- 26. Dr. Ambedkar
- 27. King George
- 28. Palkar
- 29. Ganeshpuram
- 30. Muskam
- 31. Gandhi
- 32. Bharathipuram
- 33. Andersonpet
- 34. Bazaar Street
- 35. Pandar

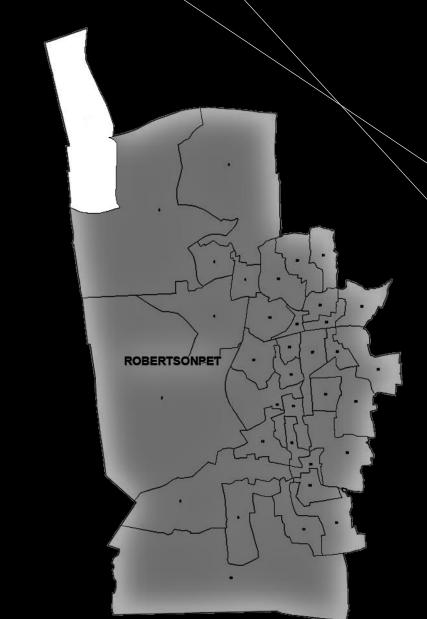
- Robertsonpet is the biggest municipality in Kolar District, which occupies 58.12 Sq. Km of area with 35 municipal wards.
- Robertsonpet Town Municipal Council was constituted under section 9 of Karnataka Municipal Act 1964.
- Municipality is upgraded to City Municipal Council in the year 1983, the mining area which was maintained earlier by sanitary board was handed over to municipality in the year 2000.
- KGF is about 30 Kms from Kolar and 100Kms from Bangalore, City is well connected by Rail and Road Transport with almost all important cities in the State.
- Robertsonpet City is about 58.12 Sq. Km in area consists 1,43,233 population as per 2011 census.
- The City is on the Deccan Plateau of centra and south India, about 3000 ft above the Sea level








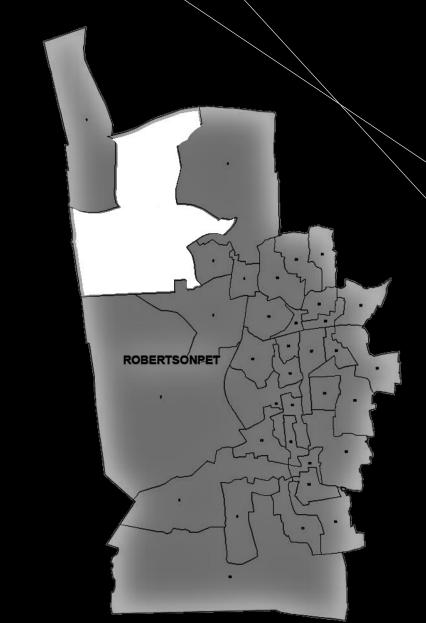
Ward Number 1
BEML OFFICERS QUARTER'S







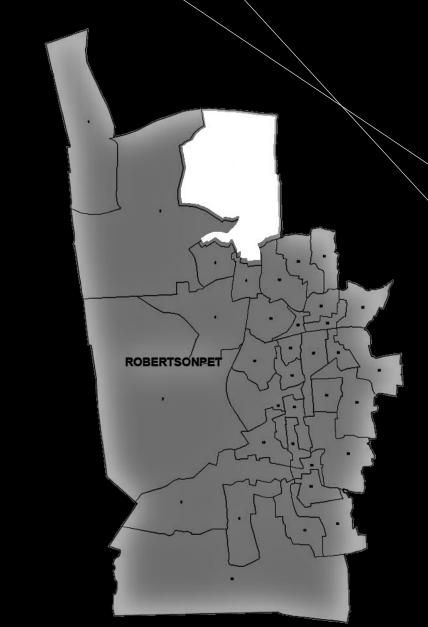
Ward Number 2
BEML EMPLOYEE'S QUARTER'S








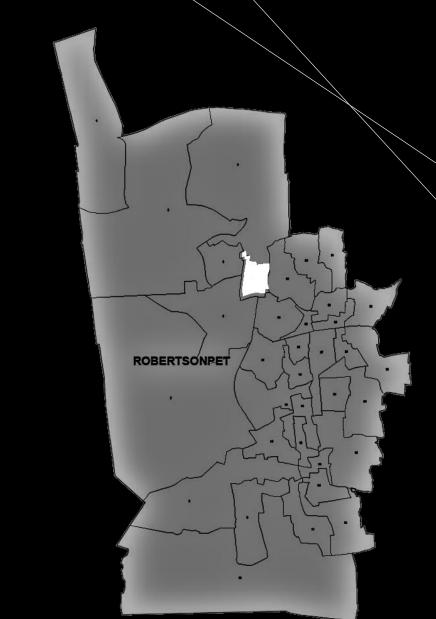
Ward Number 3
BALAGHAT







Ward Number 4
TANK BLOCK








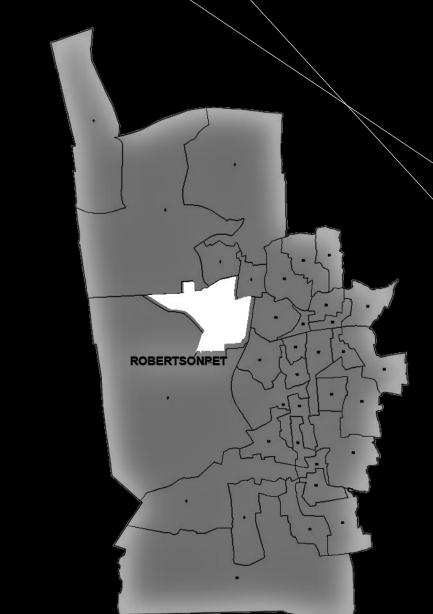
Ward Number 5
ORIENTAL







Ward Number 6 HENRY'S








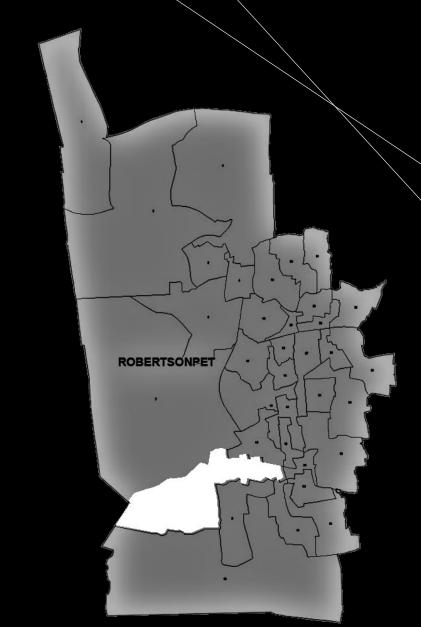
Ward Number 7
BULLEN'S








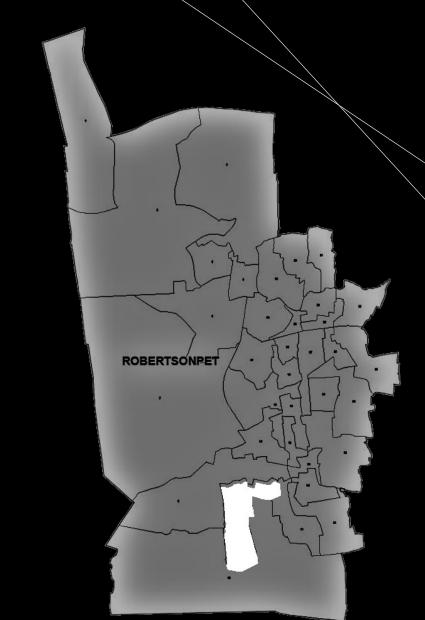
Ward Number 8 EDGAR'S








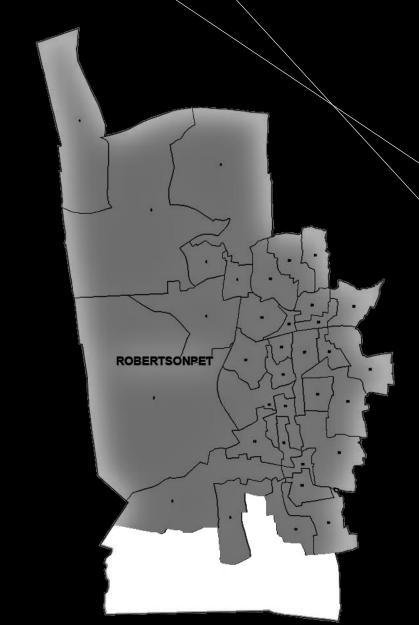
Ward Number 9 CHALLAPPA



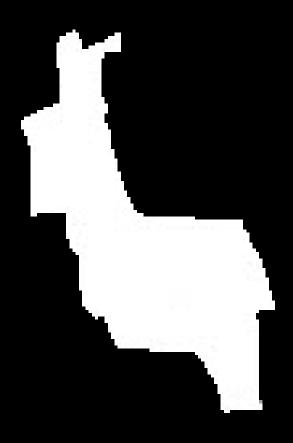




Ward Number 10 CHINNAKANNU







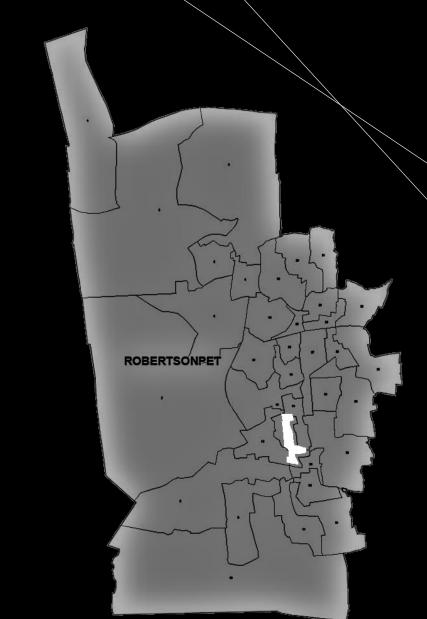
Ward Number 11 REVITTER'S BLOCK







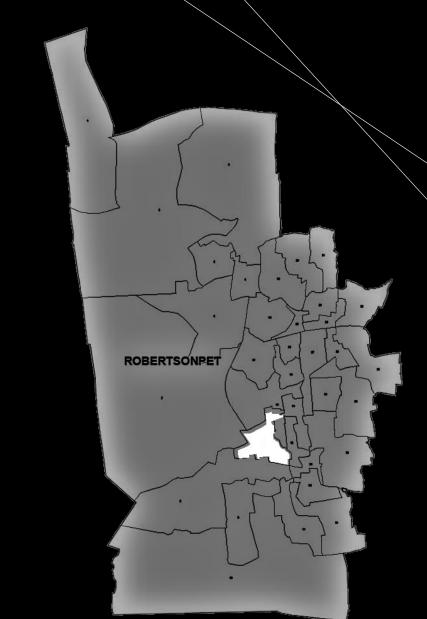
Ward Number 12 St. MARY'S







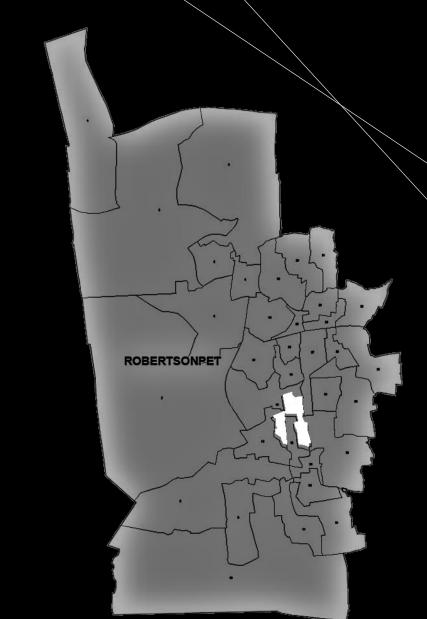
Ward Number 13 BGML HOSPITAL








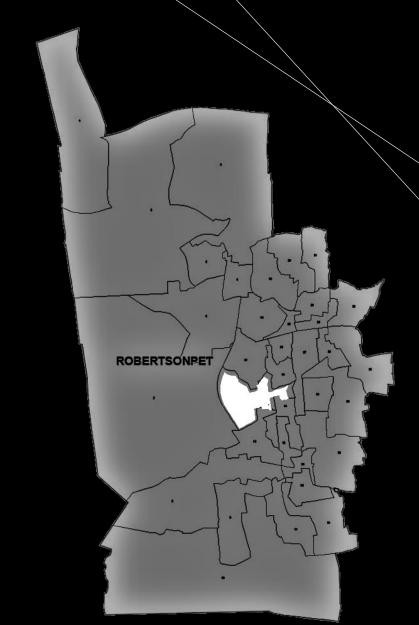
Ward Number 14 ALBERT







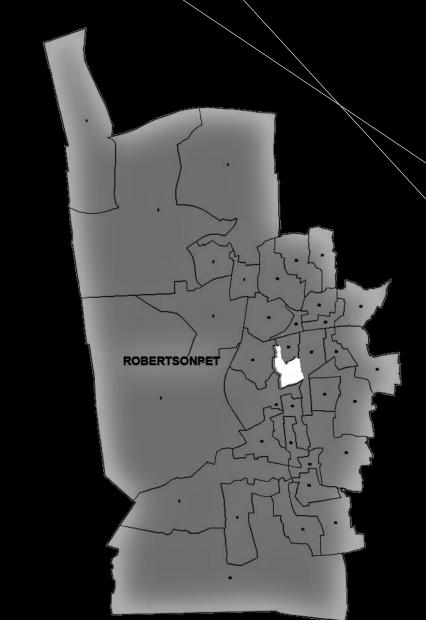
Ward Number 15 S.T BLOCK







Ward Number 16 E.T BLOCK







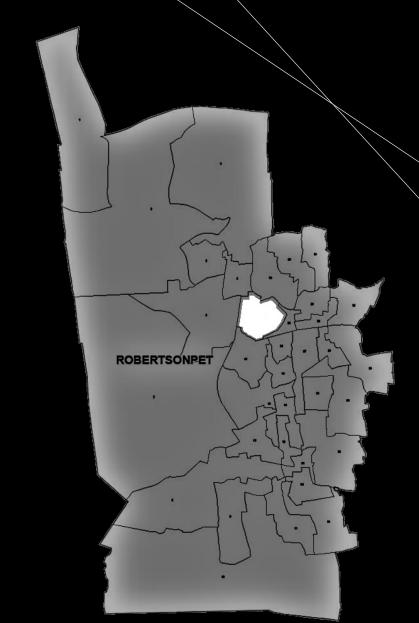
Ward Number 17 N.T BLOCK








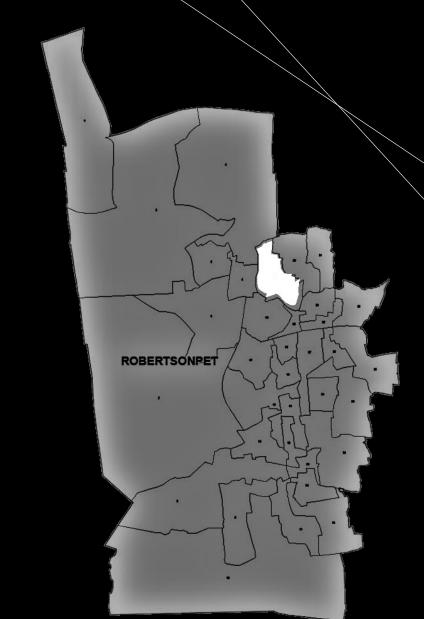
Ward Number 18 KENNEDY'S








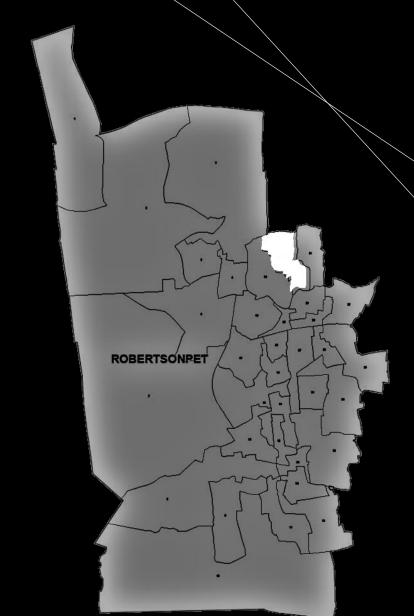
Ward Number 19 SWAMINATHAPURAM







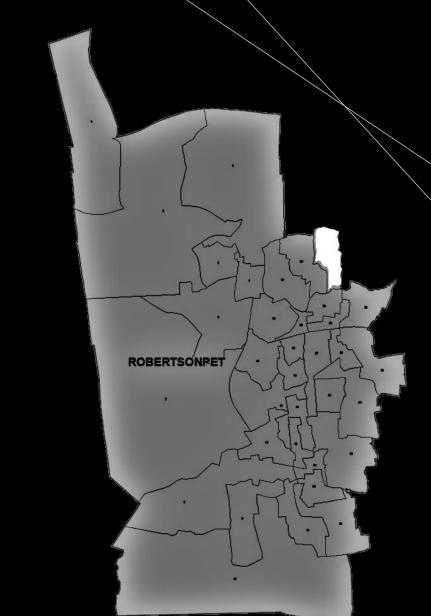
Ward Number 20 SRIRAM NAGAR







Ward Number 21 SOMESHWARA BLOCK







Ward Number 22 SWARNA NAGAR







Ward Number 23 MASJID







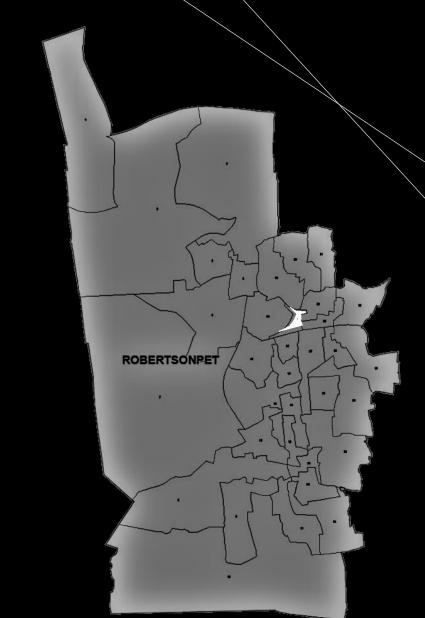
Ward Number 24 GEETHA ROAD







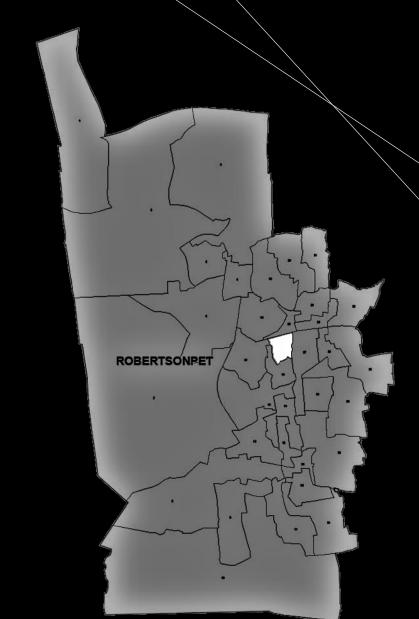
Ward Number 25 JAIN







Ward Number 26 Dr. AMBEDKAR








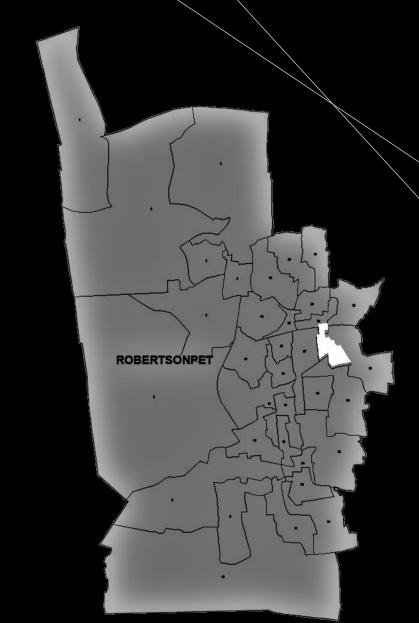
Ward Number 27 KING GEORGE







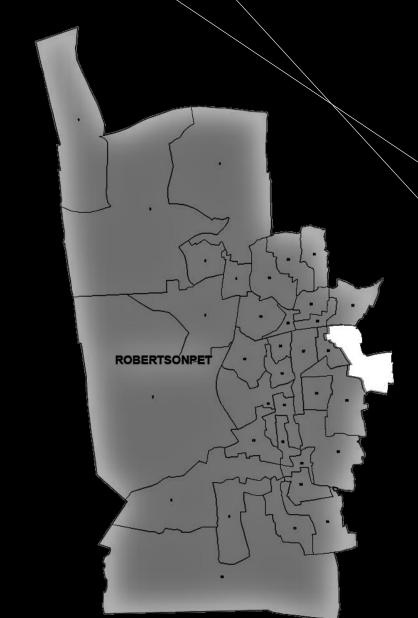
Ward Number 28 PALKAR








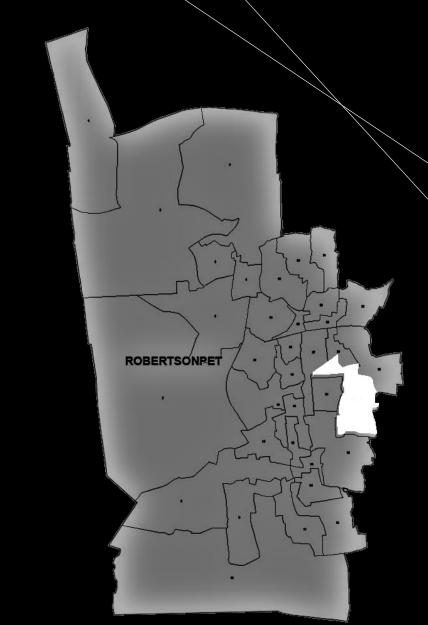
Ward Number 29 GANESHPURAM







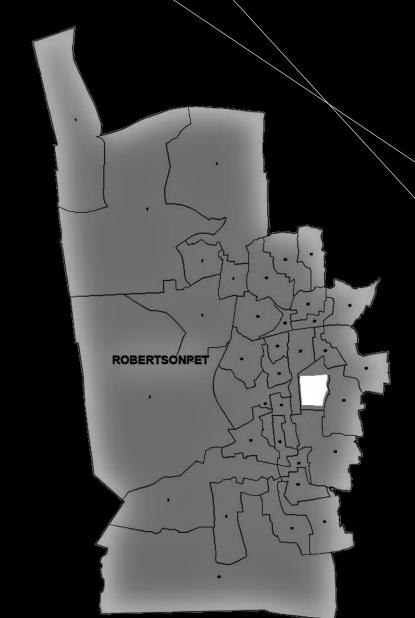
Ward Number 30 MUSKAM



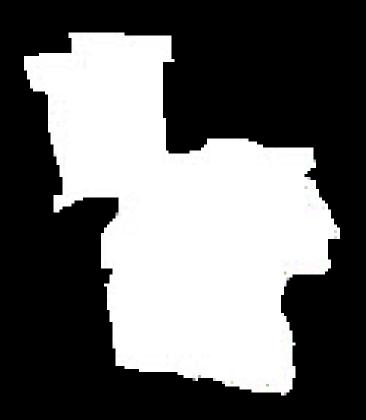




Ward Number 31 GANDHI NAGAR








Ward Number 32 BHARATHIPURAM







Ward Number 33
ANDERSONPET







Ward Number 34 BAZAAR STREET







Ward Number 35
PANDAR LANE

